

Monday 12 May 2014 - Afternoon

AS GCE GEOGRAPHY

F761/01/I Managing Physical Environments

INSERT



Duration: 1 hour 30 minutes

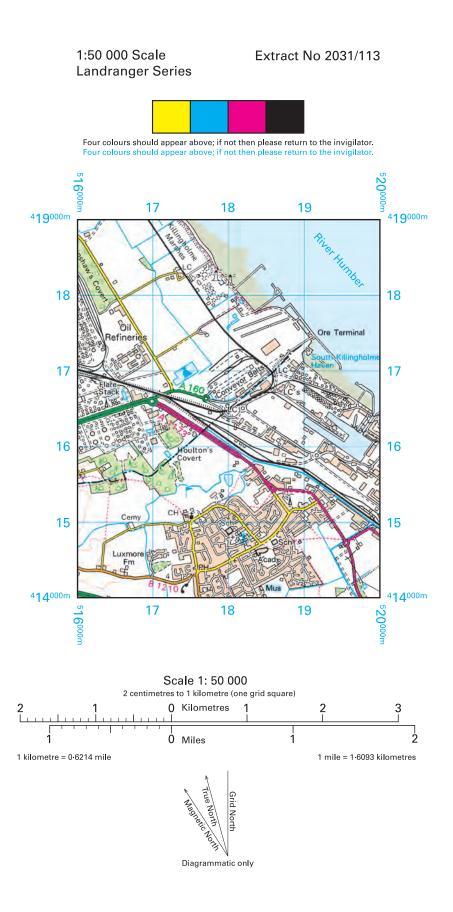
INFORMATION FOR CANDIDATES

This document consists of 8 pages. Any blank pages are indicated.

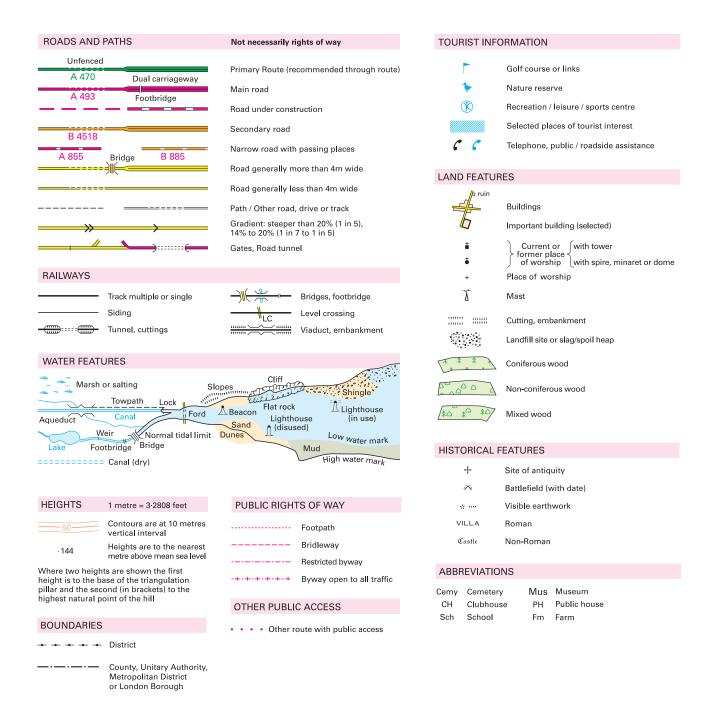
INSTRUCTION TO EXAMS OFFICER/INVIGILATOR

Do not send this Insert for marking; it should be retained in the centre or recycled.
Please contact OCR Copyright should you wish to re-use this document.

Fig. 1 OS map extract of part of a river environment



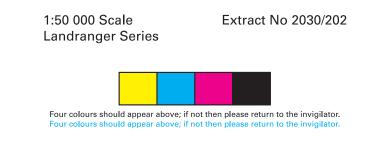


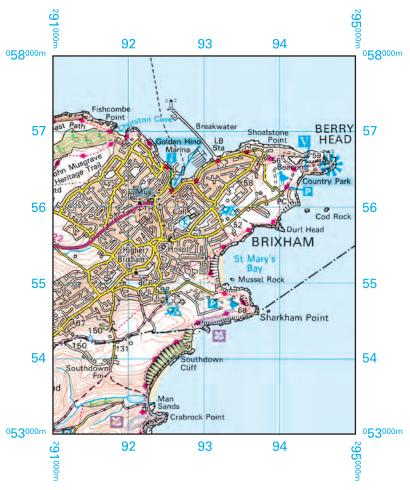


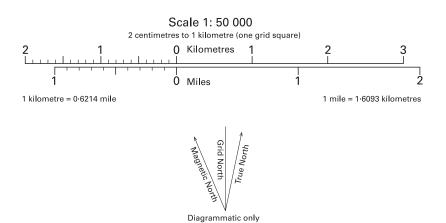
Extract produced by Ordnance Survey 2013. Licence: 100043707 © Crown copyright 2012. All rights reserved.

Ordnance Survey, OS, the OS Symbol and Landranger are registered trademarks of Ordnance Survey, the national mapping agency of Great Britain. Reproduction in whole or in part by any means is prohibited without the prior written permission of Ordnance Survey. For educational use only.

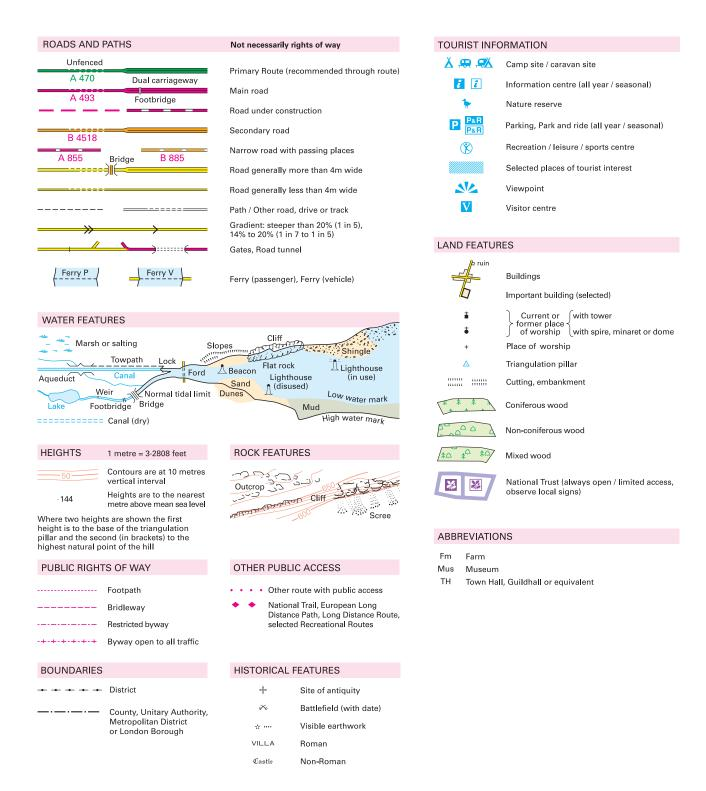
Fig. 2 OS map extract of a coastal environment











Extract produced by Ordnance Survey 2013. Licence: 100043707 © Crown copyright 2012. All rights reserved.

Ordnance Survey, OS, the OS Symbol and Landranger are registered trademarks of Ordnance Survey, the national mapping agency of Great Britain. Reproduction in whole or in part by any means is prohibited without the prior written permission of Ordnance Survey. For educational use only.

Fig. 3 Factfile for Greenland (2012)

Population (approx)	56 000
Capital	Nuuk
Latitude	60°–84° North
Main exports	Fish and fish products
Mean February temperature	-20°C (Upernaik)
Gross Domestic Product (US\$ per capita)	22126
Ice sheet cover	81%
Indigenous population	88% Greenland Inuit
Mineral raw materials	Include uranium, copper
Arable land area	1%

Fig. 4 Factfile for Namibia (2012)

Population (approx)	2100000
Capital	Windhoek
Latitude	17°-29° South
Main economic activities	Mining, agriculture, tourism
Annual precipitation	2mm (Namib Desert)
Gross Domestic Product (US\$ per capita)	6952
Hot arid/semi-arid area	90%
Indigenous population	50% Ovambo
Mineral raw materials	Include uranium, diamonds, lead
Arable land area	1%

7

BLANK PAGE



Copyright Information

OCR is committed to seeking permission to reproduce all third-party content that it uses in its assessment materials. OCR has attempted to identify and contact all copyright holders whose work is used in this paper. To avoid the issue of disclosure of answer-related information to candidates, all copyright acknowledgements are reproduced in the OCR Copyright Acknowledgements Booklet. This is produced for each series of examinations and is freely available to download from our public website (www.ocr.org.uk) after the live examination series.

If OCR has unwittingly failed to correctly acknowledge or clear any third-party content in this assessment material, OCR will be happy to correct its mistake at the earliest possible opportunity.

For queries or further information please contact the Copyright Team, First Floor, 9 Hills Road, Cambridge CB2 1GE.

OCR is part of the Cambridge Assessment Group; Cambridge Assessment is the brand name of University of Cambridge Local Examinations Syndicate (UCLES), which is itself a department of the University of Cambridge.